



# CADDIE BOOK

SUNSET HILLS

DGPT FPO TOURNAMENT LAYOUT





# SUNSET HILLS

FPO Ledgestone Layout • Pekin, IL



HOLE	1	2	3	4	5	6	7	8	9	OUT	
PAR	4	3	3	3	3	5	4	3	4	32	2
Dist. (ft.)	636	313	384	345	246	712	575	292	535	4,038	ŏ

HOLE	10	11	12	13	14	15	16	17	18	IN	TOT	
PAR	3	3	3	3	3	4	3	4	3	29	61	2
Dist. (ft.)	301	393	383	280	329	555	352	525	383	3,501	7,539	ŏ

#### **HOLE-SPECIFIC NOTES**

- HOLE 1 Woods on left are OB where marked. Lake is OB. Over white fence on right side of fairway is OB. Golf Greens and Tee Boxes are OB.
- **HOLE 2** On/Over cart paths OB. Golf Greens and Tee Boxes OB.
- HOLE 3 On/over the cart path to the right is OB. Golf green OB.
- Sand Traps play as a HAZARD. Play resulting lie +1 penalty throw.
- **HOLE 4 —** Golf green OB. On/over cart path is OB.
- Sand Traps play as a HAZARD. Play resulting lie +1 penalty throw.
- \*\* Private property on left side of fairway OB where marked by stakes.
- \*\* OB Green WARNING: Green is OB. Please DO NOT walk on greens.
- **HOLE 5 —** Water OB. Golf Greens and Tee Boxes OB.
- Sand Traps play as a HAZARD. Play resulting lie +1 penalty throw.
- HOLE 6 Cart path on right is OB line until where marked at end of tree line, then turns right, and connects to the 2nd cart path which becomes OB line from there. Pond is OB. Golf Greens and Tee Boxes are OB. Back yards on left side are OB.
- Sand Traps play as a HAZARD. Play resulting lie +1 penalty throw.

- **HOLE 7** On or over golf fairways on left and right are OB as marked. Golf Green is OB. Off course property left is OB.
- Sand traps play as a HAZARD. Play resulting lie +1 penalty throw.
- **HOLE 8 -** Golf greens are OB.
- Sand Traps play as a HAZARD. Play resulting lie +1 penalty throw.
- HOLE 9 Pond is OB. Golf tee box is OB. On/over cart paths where marked is OB. Over the far right side of the golf fairway is OB where marked.
- HOLE 10 Private backyards behind basket are OB. White columns mark OB line. Barn Roof is OB. On/Over Cart Path is OB.
- **HOLE 11 –** Water OB. Golf green is OB. Tall grass area in front of basket is OB. Residential area long of hole is OB.
- Sand Traps play as a HAZARD. Play resulting lie +1 penalty throw.
- HOLE 12 Water OB. Practice Greens OB. Parking Lot OB. Golf Tee Box OB. Roof of cart barn OB. White rock area OB. Cart Paths are in bounds on this hole.
- HOLE 13 Island Green. Tall Grass is OB. Cart Path leading to Green is OB where marked. If Tee shot goes OB, go to Drop Zone with 1 stroke penalty. DZ located at line even

with the two fence posts on either side of the cartpath. For other OB shots normal OB rules apply.

- HOLE 14 In/Over tall grass on both sides of the fairway is OB. Over white fence line is private property, OB.
- **HOLE 15** Left side as marked all the way to the basket is OB. Behind the basket as marked is OB. Fence line and private property on right side of fairway is OB.
- **HOLE 16 —** Practice greens are OB. Tall Grass on left OB where marked.
- HOLE 17 Tall grass on the left side is OB. Mandatory tree about 325' from the tee. Disc must cross below and to the left of the mando tree. The penalty for missing the mando is one throw. Throws that miss the mando must go to the drop zone.
- **HOLE 18** Patio area and practice greens are OB.





# SUNSET HILLS DGPT Tournament Layout . Pekin, IL



#### **HOLE MAPS LEGEND**

**OB Water** 



OB Area



Hazard Area



Rough / Marsh



Dirt Paths / Roads





Roads



Sidewalks/Cart Paths

Tree Trunks (approx.)



Open Area



Dirt Areas / Forest Floor



Cement Areas



Paved Areas / Parking Lots



General Water



Trees / Canopy

Bushes / Brush

Evergreens



to pin from tee





Distance Markers (ft.)





Basket (MPO/FPO)









Raised Baskets



Other Tee Boxes



Other Baskets



#### Hole Shape Swath

Measurina reference to indicate landina zone deviation from center line of play to achieve C1 or C2.



Drop Zone



Mandatory



Fences / Walls / Barriers



**Buildings / Obstructions** 

Light Posts/Poles



4

636

FEET

**193.9** m



# RULES & NOTES

**OB:** Woods on left where marked; Lake; Over white fence on right side of fairway; Golf Greens and Tee Boxes.





PAR
3
313
FEET

**95.4** m







384

**FEET** 


**117.0** m



# RULES & NOTES

**OB:** On/over the cart path right; Golf green.

HAZARD: Sand traps. Play resulting lie +1





345

**FEET** 

**105.2** m

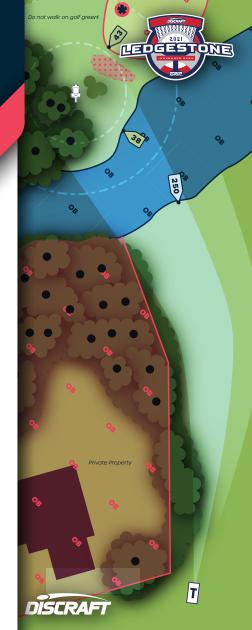


#### RULES & NOTES

OB: Golf green; On/over cart path; Private property on left where marked by stakes.

HAZARD: Sand trap. Play resulting lie +1.

WARNING: Green is OB. Please DO NOT walk on greens.





246

**FEET** 

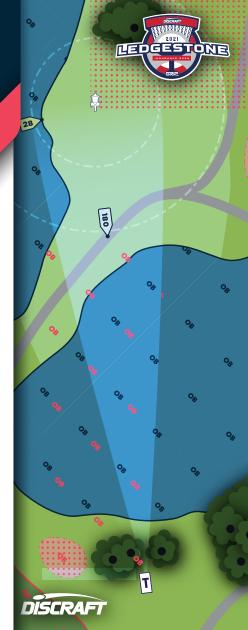
**75.0** m



# RULES & NOTES

OB: Water, Golf greens and Tee Boxes.

HAZARD: Sand traps. Play resulting lie +1.





PAR **5 712** FEET



#### RULES & NOTES

**217.0** m

OB: Cart path on right is OB line until where marked at end of tree line, then turns right, and connects to the 2nd cart path which becomes OB line from there; Pond; Golf Greens and Tee Boxes; Back yards on left side.

**HAZARD:** Sand trap. Play resulting lie +1.





4

**575** 

**FEET** 

**175.3** m

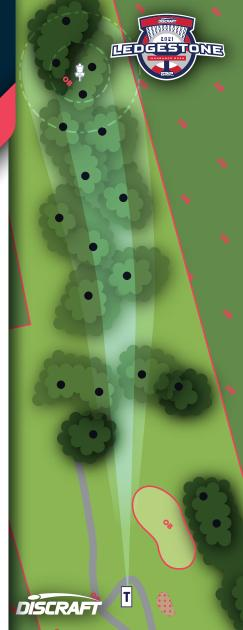


#### RULES & NOTES

**OB:** On or over golf fairways on left and right are OB as marked; Golf Green; Off course property left.

HAZARD: Sand trap. Play resulting

lie +1.





PAR 3 292 **FEET 89.0** m




#### RULES & NOTES

OB: Golf green.

HAZARD: Sand traps. Play resulting

lie +1.





4

**535** 

**FEET** 

**163.1** m



# RULES & NOTES

**OB:** Pond; Golf tee box; On/over cart paths where marked; Over the far right side of the golf fairway where marked





301

**FEET** 

**93.7** m



# RULES & NOTES

**OB:** Private backyards behind basket; White columns mark OB line. Barn Roof; On/Over Cart Path.





393

**FEET** 

**119.8** m

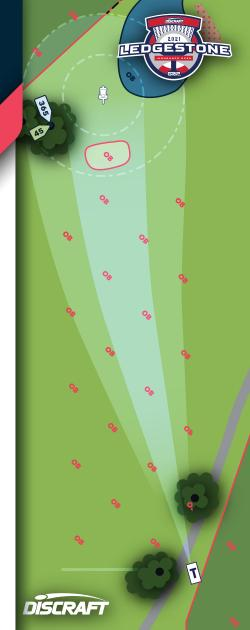


### RULES & NOTES

OB: Water, Golf green, Tall grass area in front of basket; Residential area long.

HAZARD: Sand Trap. Play resulting

lie +1.





383

**FEET** 


**116.7** m



# RULES & NOTES

**OB:** Water; Practice Greens; Parking Lot; Golf Tee Box; Roof of cart barn; White rock area.

Cart Paths are in-bounds on this hole.





3

280

**FEET** 

**85.3** m



#### RULES & NOTES

**OB:** ISLAND GREEN. Tall Grass; Cart Path leading to Green where marked.

**DROP ZONE:** If Tee shot lands OB, proceed to DZ +1. Normal OB rules apply on the rest of the hole.





329

**FEET** 

**100.3** m



### **RULES & NOTES**

OB: In/Over tall grass on both sides of the fairway; Over white fence line is private property.





4

**555** 

**FEET** 

**169.2** m



## RULES & NOTES

**OB:** Left side as marked all the way to the basket; Behind the basket as marked; Fence line and private property on right side of fairway.





352

**FEET** 

**107.3** m



RULES & NOTES

**OB:** Practice greens; Tall Grass on left where marked.





4

**525** 

**FEET** 

**160.0** m



# RULES & NOTES

**OB:** Tall grass on left side. **MANDO:** Hole must be played below and left of marked tree.

**DROP ZONE:** If MANDO is missed, proceed to DZ +1.





383

**FEET** 

**116.7** m



RULES & NOTES

**OB:** Patio area; Practice greens.

